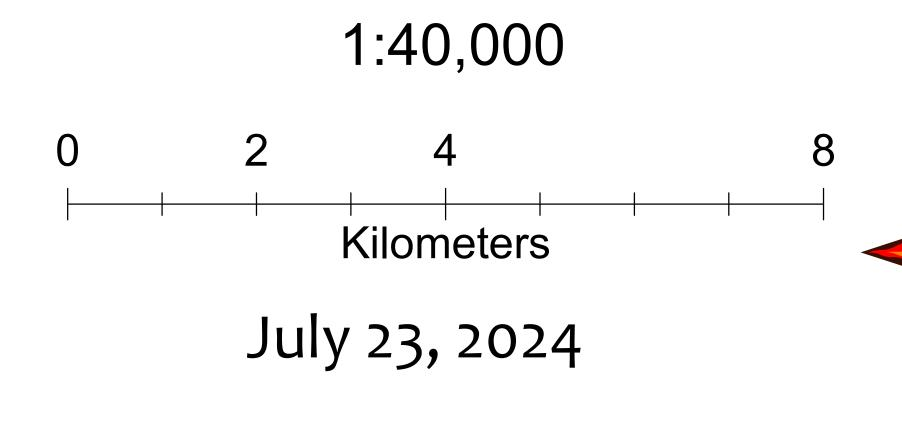
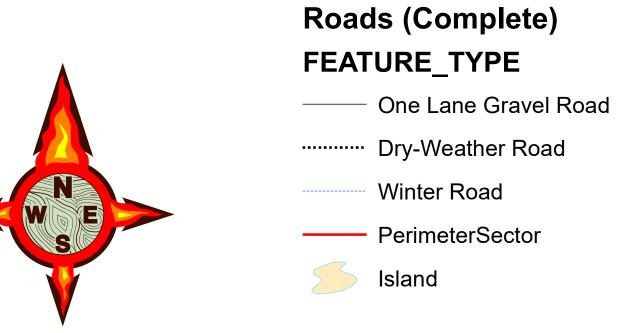


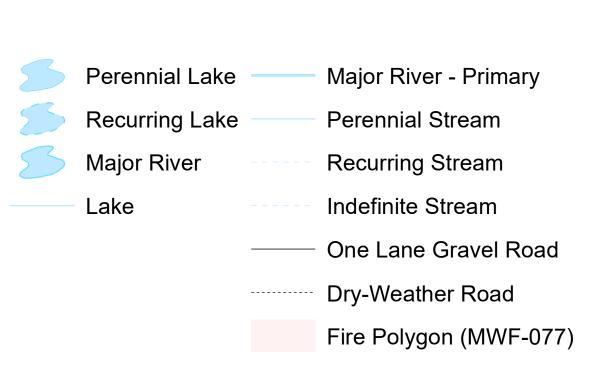
Public Map

MCX-002-2024 Cattail Lake MWF-077

Disclaimer:
This fire perimeter is an estimate based on measurements such as GPS, aerial scanning and satellite imagery. This estimated perimeter can change as more accurate measurements become available. Areas within the fire perimeter may not have been affected by wildfire.







Capture Date: 2024-July-23 0600hrs
Perimeter: 113.3 km
Area: 17962.9 Ha



Prepared by Wildfire Incident Command GIS Staff
(c) Government of Alberta 2024

Base Data Provided by the Government of Alberta
Under the Alberta Open Government Licence
All Rights Reserved
Information depicted is subject to change
The Government of Alberta assumes no

responsibility for discrepancies at time of use